

Rice Native gardens at the Field Museum



Chicago Wilderness Mapping Hub: A New Tool for Tracking Conservation Goals

June 3, 2022

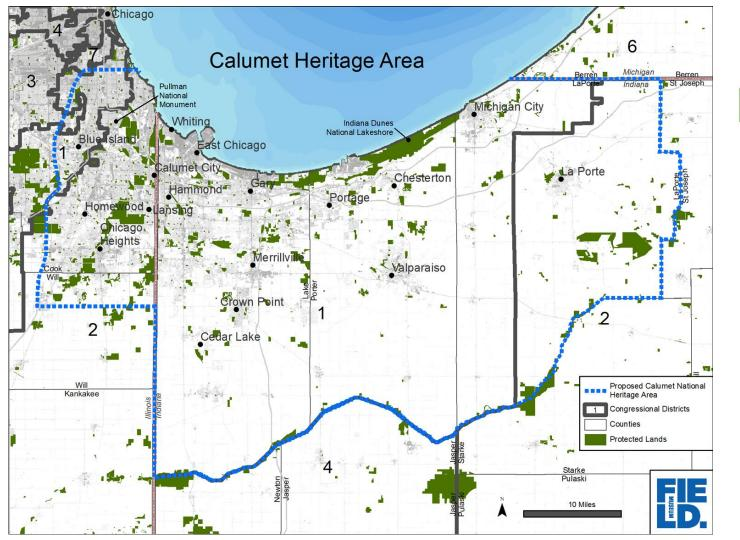
Mark Bouman

Chicago Region Program Director Keller Science Action Center mbouman@fieldmuseum.org

Mark Johnston

Lead GIS Analyst and Conservation Ecologist Keller Science Action Center mjohnston@fieldmuseum.org





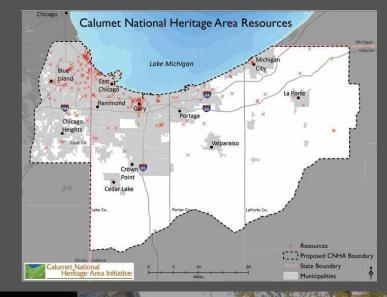









The Calumet Heritage Area is a place of nationally significant natural, industrial, labor, and cultural heritage assets, that are preserved and interpreted to advance economic opportunity, and enrich the lives of its residents and visitors from across the nation



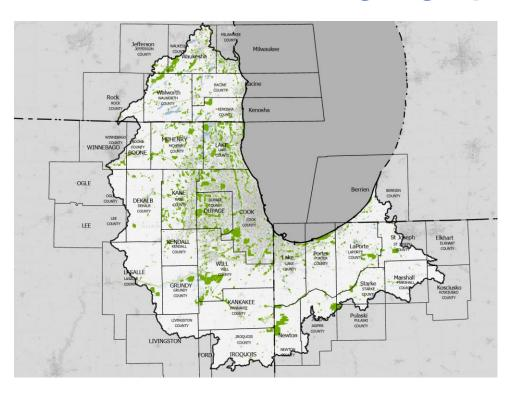








"Chicago Wilderness" is not only an organization: It's a massive geography...

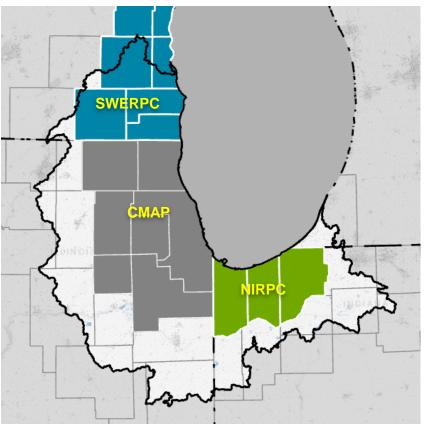


- 4 states
- 37 counties
- 553 municipalities
- 578K protected acres
- 283M agricultural acres
- 8M total acres
- >11M people

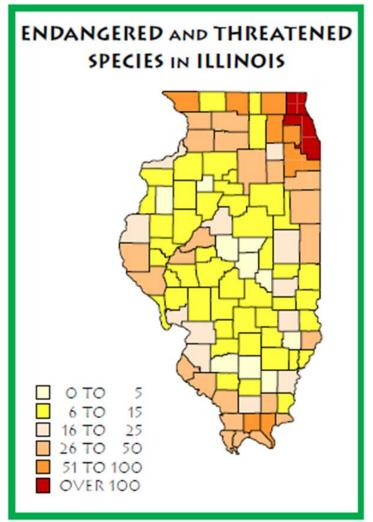



Regional Planning Agencies

- Regional planning agencies do not cover the CW geography
- No central repository for geospatial data
- Watershed plans are not collected in a central place












12 SPECIES



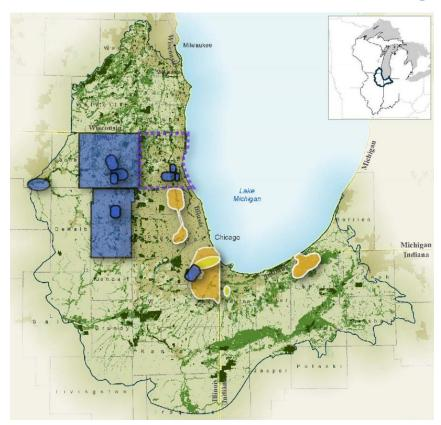


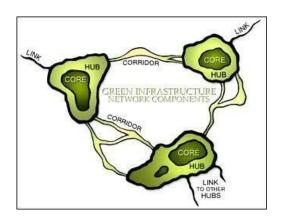
Reports and Plans





Green Infrastructure Vision (GIV)







The original "Green Infrastructure Vision"

Instead of only focusing on ecological restoration in connected green corridors...



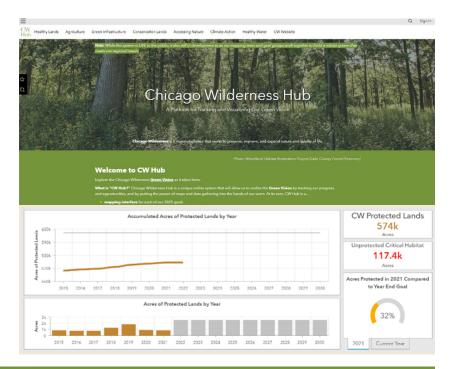
The focus now includes all sectors and engages people from **all** walks of life as expressed by 7 conservation goals...





Chicago Wilderness Green Vision & Hub







25 250+

Purpose of "CW Hub"

- Organize around key conservation goals
- Getting GIS in the hands of the public/stakeholders
- Track our regional progress
- One stop shop for regional conservation
- Landing pages for each conservation goal

(w/ Interactive maps, map galleries, and resources)

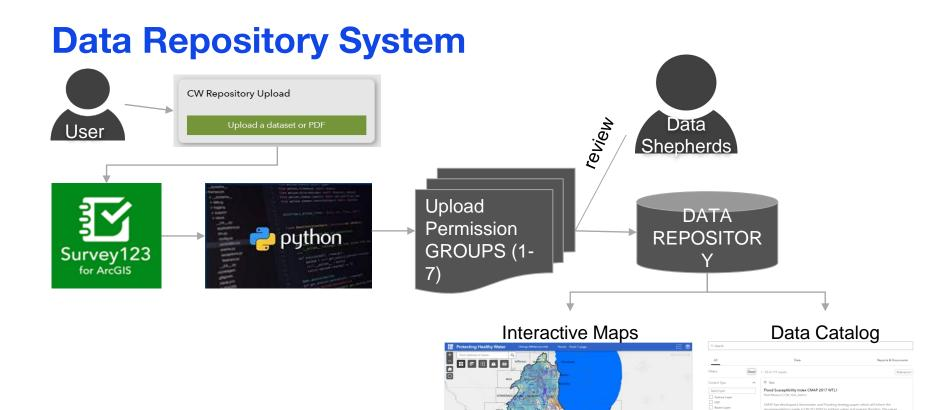


"CW Hub" Quick Tour

(Demo-1)

hub.chicagowilderness.org







Illinois Natural Areas Inventory (INAI) sites (Illinois DNR. 2021

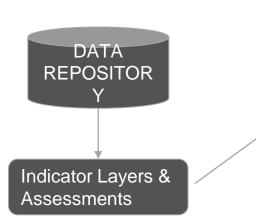
Demo 2

Using the "Data Repository"

hub.chicagowilderness.org



Data Capture and Tracking System



- Habitat designations
- Management activity
- Critical wildlife observations
- Floristic quality
- Habitat conectivity



Field Maps S123 & Quick Capture

Restoration Work



Restoration Areas (1)

Invasive Plant Observations





Demo 3

Healthy Lands Data Capture and Goal Tracking System

hub.chicagowilderness.org



Next Steps

- 1. Update goal landing pages with a clear vision of the problem and how it will be addressed.
- 2. Create robust tracking systems and dashboards for each conservation goal.
- 3. Deploy data capturing systems such as field apps for additional conservation goals.
- 4. Add thematic interactive maps.





