## RainReady Calumet Implementation Initiative

Calumet Stormwater Collaborative May 5, 2023






[ CONFIDENTIAL ]
























**BRANDON EVANS** 

Outreach and Engagement Manager



[ CONFIDENTIAL ]

### INTROS



**KRISTIN IHNCHAK Vice President** Equitable Planning





ANNA JENTZ Senior Planning Associate Equitable Planning

# GREENPRINT PARTNERS




# PAST PLANNING PROCESS





- The Plan represents the collective vision of over 2,100 residents, business owners, and municipal staff, elected representatives, regional leaders, and non-governmental organizations
- Each of the six Calumet Corridor communities has a unique path ahead and this plan will support that journey by:
  - Establishing a shared understanding of the scope, severity, and type of flooding risks across each community in the Calumet Corridor
  - Identifying and prioritizing RainReady solutions that provide multiple benefits to the community
  - Providing municipal and community leaders with a clear roadmap for plan implementation
  - Advancing existing planning and development priorities that align with the general principles of a RainReady community





## PLAN IMPLEMENTATION DETAILS

Program Details

Project Types

Maintenance

Funding Approval Deadline

Approximately \$6M available for projects that implement the RainReady Calumet plan:

- Goal to spread spending evenly across the 6 communities
- Preference for vegetative green infrastructure facilities
- Considering both public and private partners
- Both gap funding and whole project funding are available

Bioswales, Cisterns, Constructed Wetlands, Green Streets & Alleys, Native Landscaping, Porous Pavement, Rain Barrels, Rain Gardens, Stormwater Trees, & Depaving

Long-term maintenance is recommended with support and contractor support is available through 2026

ne Projects accepted through 2024







## RAINREADY PREVIOUS PLANNING PROCESS



The RainReady Plan for the Calumet Corridor was developed through both a community and data-driven planning process.

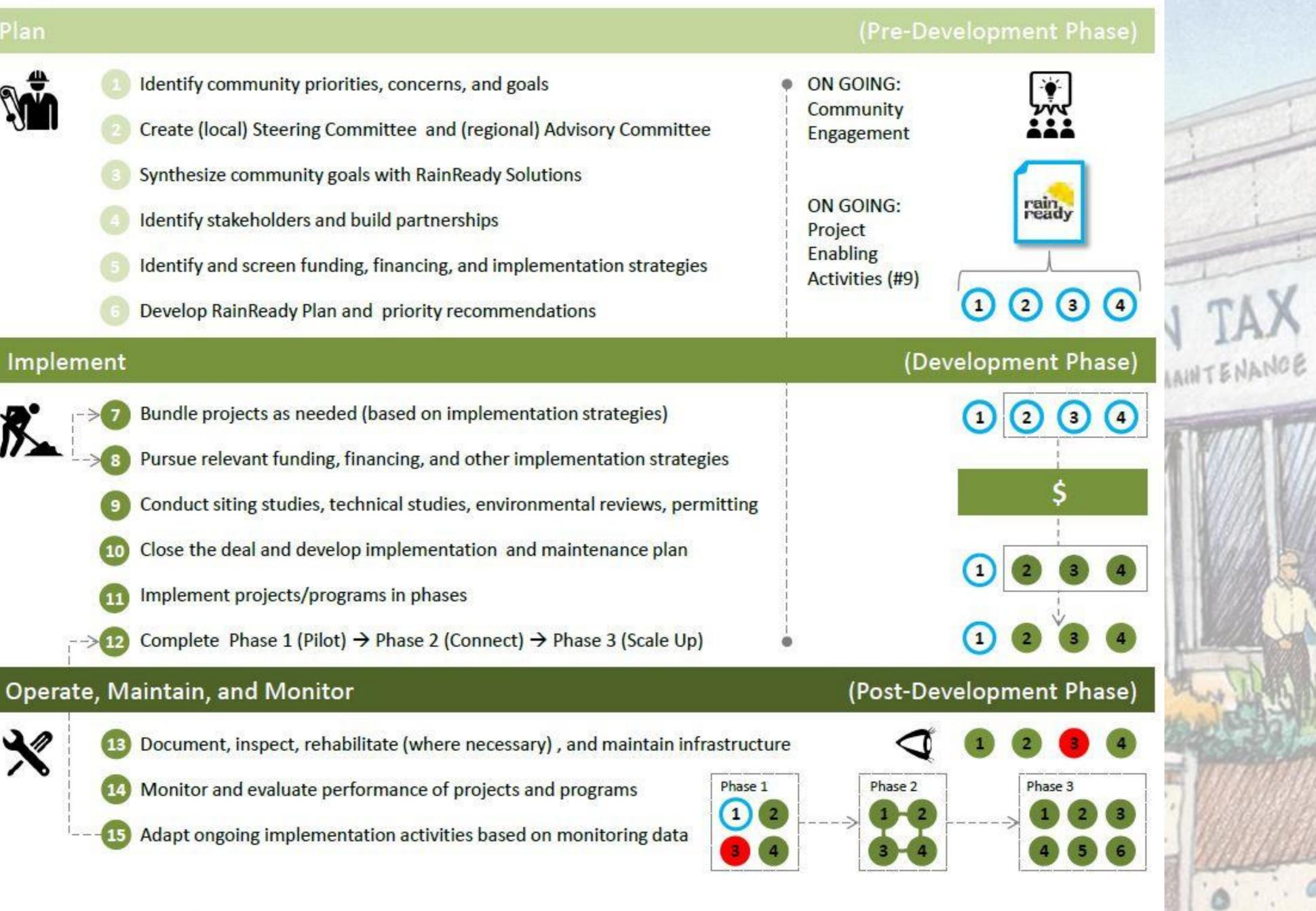


#### Plan



Identify stakeholders and build partnerships

#### Implement



#### Operate, Maintain, and Monitor



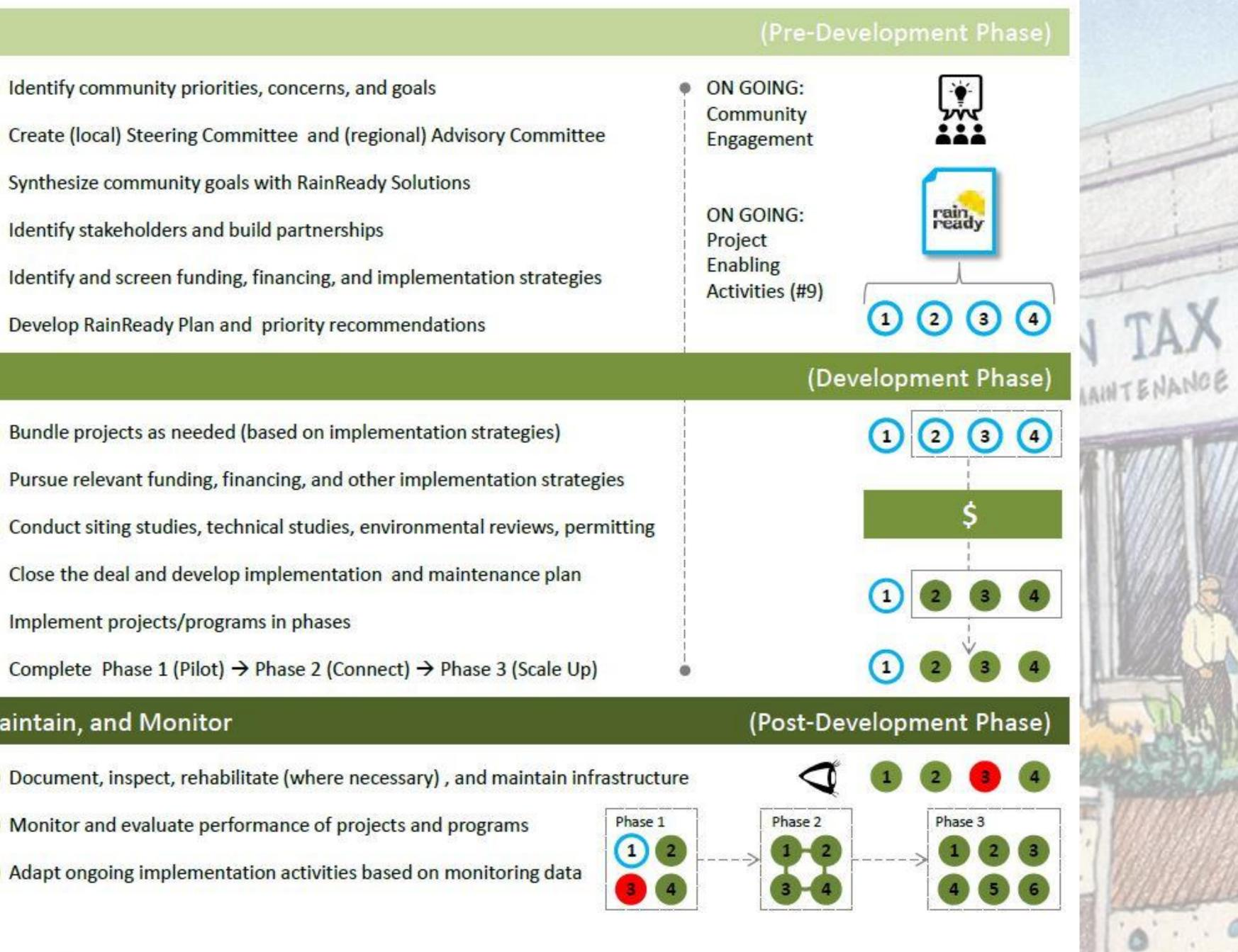
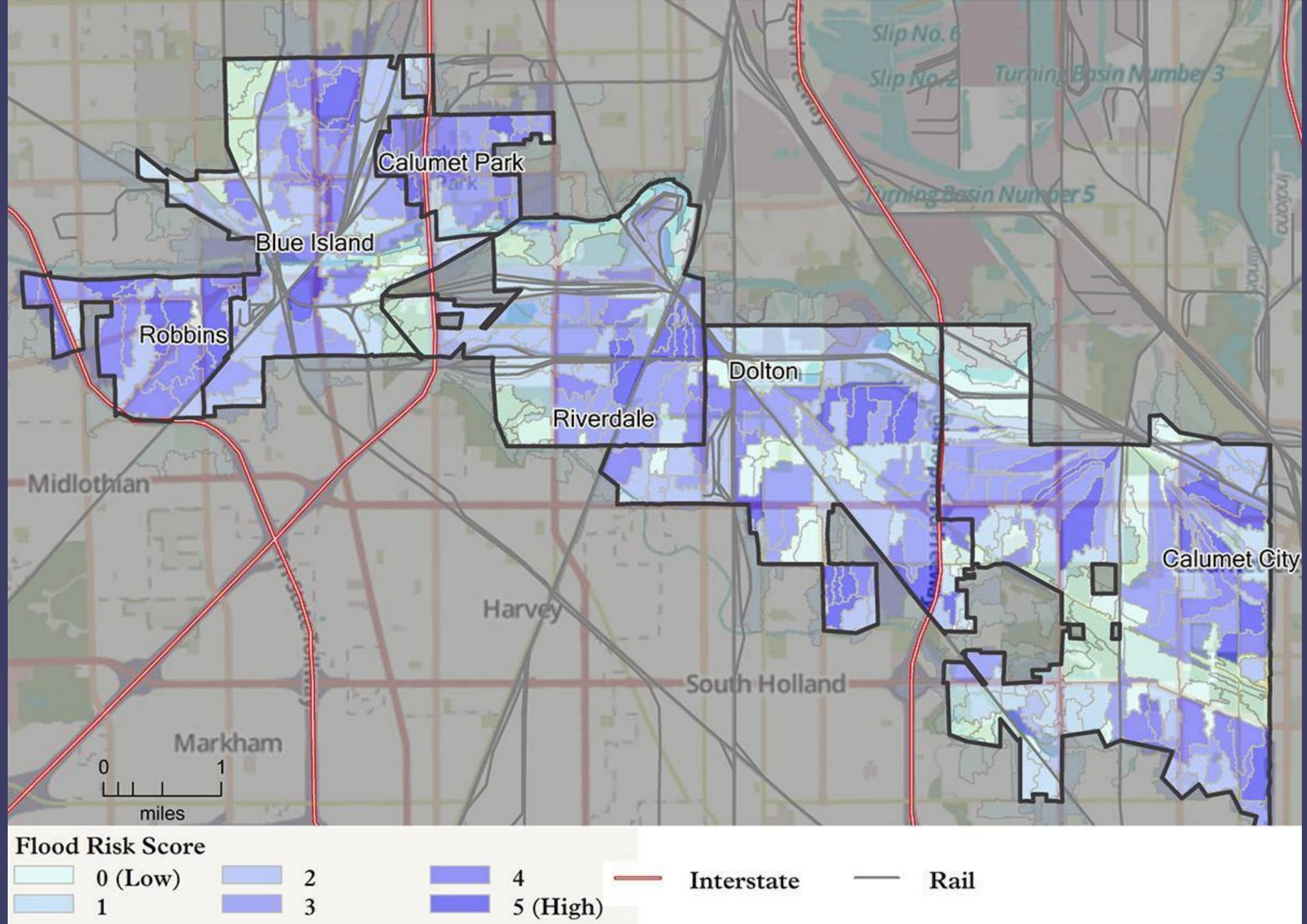


FIGURE RR-9: The Path Towards Resilience





## THE PATH FORWARD




#### REORIENT

Strategy I. Build capacity to make well-informed decisions and execute them

Strategy 2. Plan and implement projects collaboratively

Strategy 3. Promote smart, equitable, and resilient land development

*Strategy 4.* Prepare your community for future shocks and stresses



REPAIR

Strategy 1. Document your municipal sewer and stormwater drainage system

Strategy 2. Inspect and evaluate your municipal sewer and stormwater drainage system

drainage system

drainage system

- Strategy 3. Rehabilitate your municipal sewer and stormwater
- Strategy 4. Maintain your municipal sewer and stormwater



### RETROFIT

*Strategy 1.* Retrofit your homes and neighborhoods

Strategy 2. Retrofit your shopping areas, business districts, and downtown areas

Strategy 3. Retrofit your industrial centers and railroad corridors

Strategy 4. Retrofit (restore) your open space and natural areas

# PROJECT PRIORITIZATION



### GUIDING PROJECT PRINCIPLES Considerations for project prioritization and selection.

### PRIMARY

#### STORMWATER BENEFITS

Direct investment toward areas that have the most significant urban flooding issues. Choose projects that have greatest potential to manage significant stormwater volume.

#### **CO-BENEFITS**

Prioritize projects that have potential to incorporate co-benefits prioritized by the Steering Committee.

### SECONDARY

#### **BENEFITS THE PUBLIC**

Direct investment toward projects that have the greatest potential to benefit the general public, rather than a small subset of residents or business owners, and/or are public facing.

#### MAINTENANCE CAPACITY

Ensure long term stewardship & sustainability of infrastructure by selecting landowners that have sufficient capacity to maintain GSI.

#### DEMONSTRATE PROOF OF CONCEPT

Select higher profile projects that can compel future investment and serve as a launch pad for more wide-ranging plan implementation. Select projects that lend themselves to ongoing monitoring.



### PRIORITY CO-BENEFITS



#### **BEAUTIFICATION**

Beautiful, maintained landscaping are placed where people can enjoy the view.



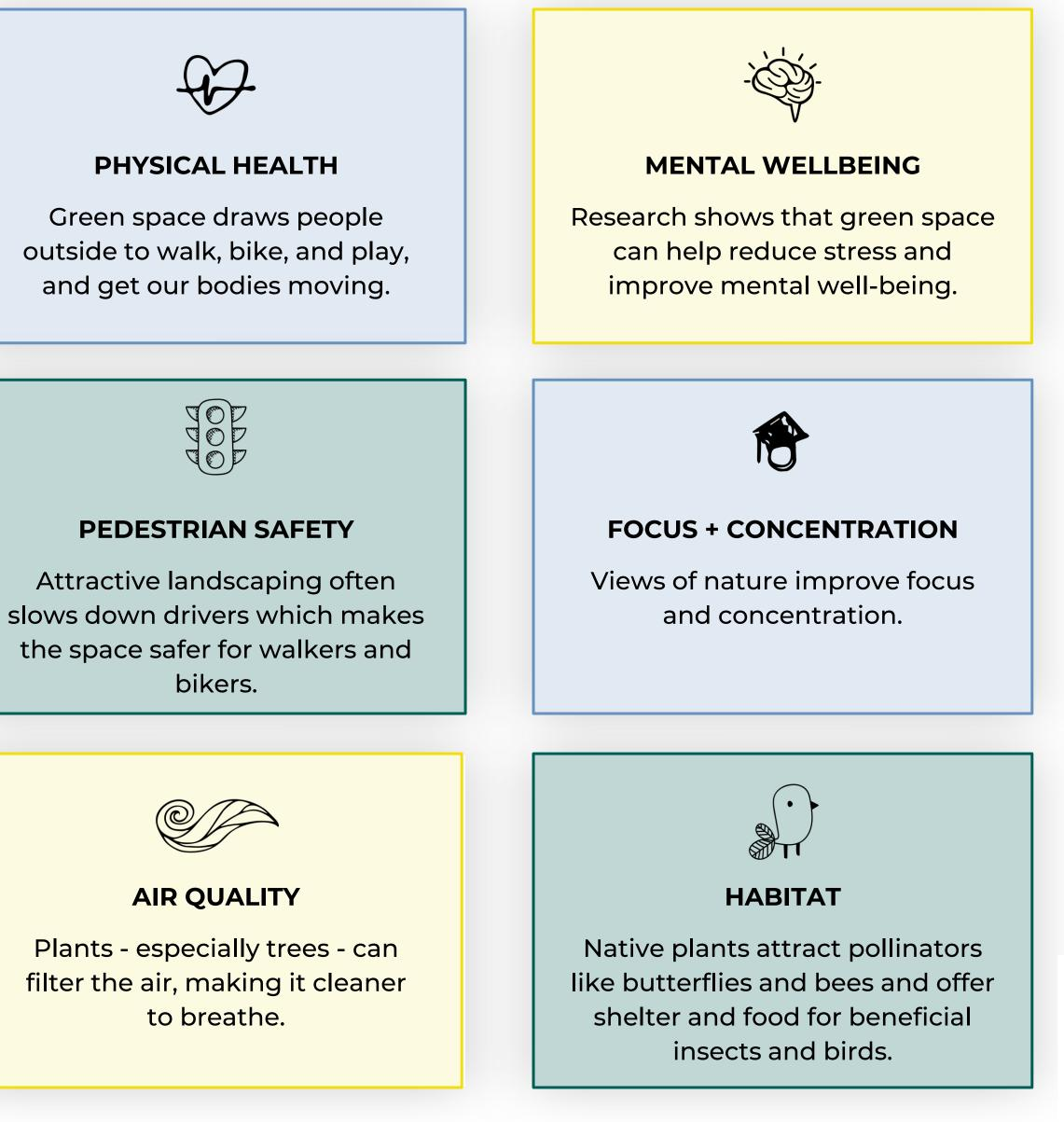
#### **PERSONAL SAFETY**

Well maintained green spaces can deter illegal activities, making communities safer.



#### **GATHERING SPACE**

Beautiful learning and gathering places can foster a sense of community and belonging.




### **STORMWATER BENEFITS**

#### **CO-BENEFITS**

- Beautification
- Mental well being
- Biodiversity
- Habitat

## Naturalized Detention Basin



Naturalized stormwater detention pond. Source: CNT RainReady Website



13

#### **STORMWATER BENEFITS**

### **CO-BENEFITS**

- Beautification
- Mental well being
- Biodiversity
- Gathering space
- Personal safety



Digital rendering of vacant lot revitalization in St. Louis, MO. Source: Greenprint Partners

### Vacant Lot Revitalization



# QUESTIONS? RESOURCES?

#### **Brandon Evans**

Outreach & Engagement Manager | CNT bevans@cnt.org

#### **Kristin Ihnchak**

VP, Equitable Planning | Greenprint Partners kristinihnchak@greenprintpartners.com